Jautush Chaudhuri

Advocate

Room No. 5, 10th Floor Delta House, 4, Government Place opp Raj Bhawan, Kolkata ~ 700 001 Mob : +91- 9831268507 Email : j<u>autush@gmail.com</u>

TITLE REPORT

Under instructions and on behalf of my Client, **Messieurs Vinayak Realtech Properties LLP**, I have caused searches to be made in respect of the Said Property (defined below) and the details of searches are given under:

1. Definitions

- 1.1 In this Report, unless it is contrary or repugnant to the subject or context:
- 1.1.1 Said Property shall mean piece or parcel of land measuring 36.37 (thirty six point three seven) decimal, more or less, comprised in C.S. *Dag* No. 727, R.S./L.R. *Dag* No. 864, recorded in R.S. *Khatian* No. 416, L.R. *Khatian* No. 1270, *Mouza* Kalikapur, J.L. No. 40, *Touzi* No. 173, within the Jurisdiction of Patharghata *Gram Panchayat*, Police Station Rajarhat, Sub-Registration District Rajarhat, New Town, Kolkata-700135, District North 24 Parganas, the Said Property is more fully described in the Schedule below.
- 1.1.2 Owner shall mean Saswat Developer Private Limited, a private limited company governed by the provisions of the Companies Act, 2013, having its registered office at 9th Floor, Om Tower, 32, Jawaharlal Nehru Road, Post Office Middleton Row, Kolkata-700071, Police Station Park Street, District Kolkata [PAN AAKCS4828D] [CIN U70101WB2007PTC112421].
- 1.1.3 Developer shall mean Vinayak Realtech Properties LLP, a limited liability partnership firm governed by the provisions of the Limited Liability Partnership Act, 2008, having its registered office at T-68, Teghoria Main Road, Post Office Hatiara, Kolkata 700157, Police Station Baguiati, District North 24 Parganas [PAN AASFV1939M].

Tautush

2. Production of Title Documents

2.1 Inspection of original/certified copies of documents of title in respect of the Said Property were given and photocopies were produced before me, details whereof are mentioned in **Annexure A** hereto.

3. Offices Were Searches Have Been Conducted

3.1 **Registration Offices**

Index- II

From the year 1994 to 2024 in respect of **R.S./L.R.** *Dag* **No. 864**, recorded in R.S. *Khatian* No. 416, **L.R.** *Khatian* **No. 1270**, *Mouza* Kalikapur, J.L. No. 40, *Touzi* No. 173, within the Jurisdiction of Patharghata *Gram Panchayat*, Police Station Rajarhat, Sub-Registration District Rajarhat, New Town, Kolkata-700135, District North 24 Parganas.

- Registrar of Assurances, Kolkata
- District Sub-Registrar, Barasat
- Additional District Sub-Registrar, Bidhan Nagar
- Additional District Sub-Registrar, Rajarhat

*NOTE: Prior to 2002, for non-electronic documents search reports are based on physical inspection of the Index at the Registration Office by our representative. However, for the period from 2002 onwards for electronic documents, our representative is not given access to the Index in the Registration Office and has to rely on oral information supplied by Registration Office personnel and hence, our search report remains incomplete with regard to Index for the above period from 2002 onwards.

For result/analysis of searches conducted in the above offices, please refer to detail of **Annexure B** hereto.

Jantush

3.2 Block Land & Land Reforms Office, Rajarhat

3.2.1 Online Plot Information for Block Land & Land Reforms Office, Rajarhat

For result/analysis of search conducted in the above office, please refer to detail of **Annexure C** hereto.

3.3 Central Registry of Securitisation Asset Reconstruction and Security Interest of India

3.3.1 Asset based Search Report from the agency.

For result/analysis of search conducted in the above office, please refer to detail of **Annexure D** hereto.

3.4 **Registrar of Companies**

3.4.1 Charges with regard to the Said Property.

For result/analysis of search conducted in the above office, please refer to detail of **Annexure E** hereto.

4. Title and Background

- 4.1 Ownership of Khetrannath Bhattacharya: Khetrannath Bhattacharya was the sole and absolute owner of land classified as *bagan* (orchard) measuring 52.5 (fifty two point five) decimal, comprised in R.S./L.R. *Dag* No. 864, R.S. *Khatian* No. 416, L.R. *Khatian* No. 313, *Mouza* Kalikapur, J.L. No. 40, Police Station Rajarhat, within the jurisdiction of Patharghata *Gram Panchayat*, Sub-Registration District Rajarhat, District North 24 Parganas (hereinafter referred to as Khetranath's Mother Property).
- 4.2 **Demise of Khetrannath Bhattacharya:** On 6th December, 1957, Khetrannath Bhattacharya, a Hindu, governed by the *Dayabhaga* School of Hindu Law, died intestate, leaving behind him surviving his, wife, Jibantara Debi, his 4 (four) sons,



namely, (**1**) Sambhu Nath Bhattacharya (**2**) Sankar Bhattacharya (3) Biswanath Bhattacharya and (**4**) Rabindranath Bhattacharya and his 2 (two) daughters, namely, (**1**) Gita Chakraborty and (**2**) Latika Bhattacharyya, as his only legal heirs and heiresses, who jointly and in equal share inherited the right, title and interest of Late Khetrannath Bhattacharya *inter alia* in Khetranath's Mother Property having 1/7th share each.

S1.	Name of Legal Heir	R.S./L.R.	Total Area in	Area
No.		Dag No.	Dag (in	Inherited (in
			decimal)	decimal)
1.	Jibantara Debi	864	105	7.5
2.	Sambhu Nath Bhattacharya	864	105	7.5
3.	Sankar Bhattacharya	864	105	7.5
4.	Biswanath Bhattacharya	864	105	7.5
5.	Rabindranath Bhattacharya	864	105	7.5
6.	Gita Chakraborty	864	105	7.5
7.	Latika Bhattacharyya	864	105	7.5
			Total	52.5

- 4.3 Sale by Jibantara Debi & Anr.: By a Deed of Conveyance dated 24th March, 1958, registered in the Office of the Sub-Registrar, Cossipore, Dum Dum, in Book No. I, Volume No. 47, at Pages 12 to 23, Being No. 2274 for the year 1958, Jibantara Debi and Gita Chakraborty being the legal heiresses of Late Khetrannath Bhattacharya sold, conveyed and transferred *inter alia* their share in Khetranath's Mother Property i.e. 15 (fifteen) decimal to (1) Sambhu Nath Bhattacharya (2) Sankar Bhattacharya (3) Biswanath Bhattacharya and (4) Rabindranath Bhattacharya, free from all encumbrances.
- 4.4 **Ownership of Khetranath's Mother Property:** Pursuant to the above joint sale of share by Jibantara Debi and Gita Chakraborty, ownership of Khetranath's Mother Property stands as described in the chart tabulated below:

Jantush

Sl.	Name of Legal Heir	R.S./L.R.	Total Area in	Area
No.		Dag No.	Dag (in	Inherited (in
			decimal)	decimal)
1.	Sambhu Nath	864	105	11.25
	Bhattacharya			
2.	Sankar Bhattacharya	864	105	11.25
3.	Biswanath Bhattacharya	864	105	11.25
4.	Rabindranath Bhattacharya	864	105	11.25
5.	Latika Bhattacharyya	864	105	7.5
			Total	52.5

- 4.5 Ownership of Sankar Bhattacharya: Thus, Sankar Bhattacharya became the sole and absolute owner of land measuring 11.25 (eleven point two five) decimal out of Khetranath's Mother Property, free from all encumbrances and Sankar Bhattacharya got his name mutated under L.R. *Khatian* No. 470 (Sankar's Property).
- 4.6 First Sale to Saswat Developer Private Limited: By a Deed of Conveyance dated 8th May, 2007, registered in the Office of the District Sub-Registrar, Barasat, in Book No. I, Volume No. 5, at Pages 7014 to 7039, Being No. 03693 for the year 2007, Sankar Bhattacharya *inter alia* sold conveyed and transferred Sankar's Property, i.e. land classified as *bagan* (orchard) measuring 11.25 (eleven point two five) decimal, comprised in R.S./L.R. Dag No. 864, R.S. *Khatian* No. 416, L.R. *Khatian* No. 470, *Mouza* Kalikapur, J.L. No. 40, Police Station Rajarhat, within the jurisdiction of Patharghata *Gram Panchayat*, Sub-Registration District Rajarhat, District North 24 Parganas out of Khetranath's Mother Property to Saswat Developer Private Limited, the Owner herein, free from all encumbrances and for the consideration mentioned therein.
- 4.7 Ownership of Rabindranath Bhattacharya: Rabindranath Bhattacharya was sole and absolute owner of *inter alia* land classified as *bagan* (orchard) measuring 11.25 (eleven point two five) decimal, comprised in R.S./L.R. *Dag* No. 864, R.S. *Khatian* No. 416, L.R. *Khatian* No. 424, *Mouza* Kalikapur, J.L. No. 40, Police Station

Rajarhat, within the jurisdiction of Patharghata *Gram Panchayat*, Sub-Registration District Rajarhat, District North 24 Parganas (**Rabindranath's Property**), free from all encumbrances.

- 4.8 **Demise of Rabindranath Bhattacharya:** Rabindranath Bhattacharya, a Hindu, governed by the *Dayabhaga* School of Hindu Law, died intestate, leaving behind him surviving his, wife, Minati Bhattacharjee, his only son, Mithun Bhattacharjee and his only daughter, Piu Bhattacharjee, as his only legal heir and heiresses, who jointly and in equal share inherited the right, title and interest of Late Rabindranath Bhattacharya *inter alia* in Rabindranath's Property having 1/3rd share each.
- 4.9 Sale to Biswanath Bhattacharya: By a Deed of Conveyance dated 23rd June, 2004, registered in the Office of the District Sub-Registrar, Barasata, in Book No. I, Being No. 400 for the year 2006, (1) Minati Bhattacharjee (2) Mithun Bhattacharjee and (3) Piu Bhattacharjee jointly sold, conveyed and transferred to Biswanath Bhattacharya, land measuring 5 (five) decimal out of Rabindranath's Property (Biswanath's Purchased Property), free from all encumbrances and for the consideration mentioned therein.
- 4.10 Second Sale to Saswat Developer Private Limited: By an Indenture dated 30th April, 2007, registered in the Office of District Sub-Registrar, Barasat, in Book No. I, Volume No. 5, at Pages 3542 to 3557, Being No. 3507 for the year 2007, (1) Minati Bhattacharjee (2) Mithun Bhattacharjee and (3) Piu Bhattacharjee *inter alia* sold conveyed and transferred land measuring 6.25 (six point two five) decimal, more or less, out of Rabindranath's Property to Saswat Developer Private Limited, the Owner herein, free from all encumbrances and for the consideration mentioned therein.
- 4.11 Ownership of Sambhu Nath Bhattacharya: Sambhu Nath Bhattacharya was sole and absolute owner of *inter alia* land classified as *bagan* (orchard) measuring 11.25 (eleven point two five) decimal, comprised in R.S./L.R. *Dag* No. 864, R.S. *Khatian* No. 416, L.R. *Khatian* No. 472, *Mouza* Kalikapur, J.L. No. 40, Police Station Rajarhat, within the jurisdiction of Patharghata Gram Panchayat, Sub-Registration

Tautush

District Rajarhat, District North 24 Parganas (**Sambhu's Property**), free from all encumbrances.

- 4.12 Sale to Biswanath Bandyopadhyay: By a Deed of Conveyance dated 31st January, 1984, registered in the Office of the Additional District Sub-Registrar, Bidhannagar, in Book No. I, Being No. 839 for the year 1984, Sambhu Nath Bhattacharya *inter alia* sold, conveyed and transferred to Biswanath Bandyopadhyay, Sambhu's Property, land classified as *bagan* (orchard) measuring 11.25 (eleven point two five) decimal, comprised in R.S./L.R. *Dag* No. 864, R.S. *Khatian* No. 416, L.R. *Khatian* No. 472, *Mouza* Kalikapur, J.L. No. 40, Police Station Rajarhat, within the jurisdiction of Patharghata *Gram Panchayat*, Sub-Registration District Rajarhat, District North 24 Parganas, free from all encumbrances and for the consideration mentioned therein.
- 4.13 **Demise of Biswanath Bandyopadhyay:** Biswanath Bandyopadhyay, a Hindu, governed by the *Dayabhaga* School of Hindu Law, died intestate, leaving behind him surviving his, wife, Santi Banerjee, his only son, Arup Banerjee and his only daughter, Archana Mandal, as his only legal heir and heiresses, who jointly and in equal share inherited the right, title and interest of Late Sambhu Nath Bhattacharya *inter alia* in Sambhu's Property having 1/3rd share each.
- 4.14 Third Sale to Saswat Developer Private Limited: By a Deed of Conveyance dated 5th March, 2018, registered in the Office of the Additional Registrar of Assurances IV, Kolkata, in Book No. I, Volume No. 1904-2018, at Pages 107255 to 107288, Being No. 190402267 for the year 2018, (1) Santi Banerjee (2) Arup Banerjee and (3) Archana Mandal, jointly *inter alia* sold, conveyed and transferred Sambhu's Property to Saswat Developer Private Limited, the Owner herein, free from all encumbrances and for the consideration mentioned therein.
- 4.15 Ownership of Biswanath Bhattacharya: Biswanath Bhattacharya was sole and absolute owner of *inter alia* land classified as *bagan* (orchard) measuring 11.25 (eleven point two five) decimal, comprised in R.S./L.R. *Dag* No. 864, R.S. *Khatian* No. 416, *Mouza* Kalikapur, J.L. No. 40, Police Station Rajarhat, within the jurisdiction of Patharghata *Gram Panchayat*, Sub-Registration District Rajarhat, District North 24 Parganas (Biswanath's Inherited Property), free from all

encumbrances. Therefore, Biswanath Bhattacharya became the sole and absolute owner of (1) Biswanath's Purchased Property and (2) Biswanath's Inherited Property (collectively **Biswanath's Property**), free from all encumbrances.

- 4.16 **Sale to Oscar Business Private Limited:** By a Deed of Conveyance dated 23rd February, 2007, registered in the Office of the District Sub-Registrar, Barasat, in Book No. I, Being No. 2475 for the year 2007, Biswanath Bhattacharya *inter alia* sold, conveyed and transferred to Biswanath's Property to Oscar Business Private Limited, the Owner herein, free from all encumbrances and for the consideration mentioned therein.
- 4.17 Fourth Sale to Saswat Developer Private Limited: By a Deed of Conveyance dated 12th April, 2007, registered in the Office of the District Sub-Registrar, Barasat, in Book No. I, CD Volume No. 4, at Pages 5540 to 5557, Being No. 03028 for the year 2007, Oscar Business Private Limited sold, conveyed and transferred *inter alia* Biswanath's Property, i.e. land classified as *bagan* (orchard) measuring 16.25 (sixteen point two five) decimal, comprised in R.S./L.R. *Dag* No. 864, R.S. *Khatian* No. 416, *Mouza* Kalikapur, J.L. No. 40, Police Station Rajarhat, within the jurisdiction of Patharghata *Gram Panchayat*, Sub-Registration District Rajarhat, District North 24 Parganas to Saswat Developer Private Limited, the Owner herein, free from all encumbrances and for the consideration mentioned therein.
- 4.18 Ownership of Latika Bhattacharya: Latika Bhattacharya was sole and absolute owner of *inter alia* land classified as *bagan* (orchard) measuring 7.5 (seven point five) decimal, comprised in R.S./L.R. *Dag* No. 864, R.S. *Khatian* No. 416, *Mouza* Kalikapur, J.L. No. 40, Police Station Rajarhat, within the jurisdiction of Patharghata *Gram Panchayat*, Sub-Registration District Rajarhat, District North 24 Parganas (Latika's Property), free from all encumbrances.
- 4.19 **Demise of Latika Bhattacharya:** On 7th July, 2000, Latika Bhattacharya, a Hindu, governed by the *Dayabhaga* School of Hindu Law, died intestate, leaving behind her surviving her husband, Triguna Charan Bhattacharjee and her, only son, Dipak Bhattacharjee, as her only legal heirs, who jointly and in equal share inherited the right, title and interest of Late Latika Bhattacharya *inter alia* in Latika's Property, free from all encumbrances.



- 4.20 **Demise of Triguna Charan Bhattacharya:** On 26th May, 2002, Triguna Charan Bhattacharya, a Hindu, governed by the *Dayabhaga* School of Hindu Law, died intestate, leaving behind him surviving his only son, Dipak Bhattacharjee, as his only legal heir, who solely inherited the right, title and interest of Late Triguna Charan Bhattacharya *inter alia* in Latika's Property, free from all encumbrances.
- 4.21 Sale to Jyotsna Bibi: By a Deed of Conveyance dated 27th June, 2016, registered in the Office of the Additional District Sub-Registrar, Rajarhat, New Town, in Book No. I, Volume No. 1523-2016, at Pages 215067 to 215086, Being No. 152307001 for the year 2016, Dipak Bhattacharjee sold, conveyed and transferred land measuring 2.5 (two point five) decimal out of Latika's Property to Jyotsna Bibi, free from all encumbrances and for the consideration mentioned therein.
- 4.22 Sale to Serina Bibi: By a Deed of Conveyance dated 27th June, 2016, registered in the Office of the Additional District Sub-Registrar, Rajarhat, New Town, in Book No. I, Volume No. 1523-2016, at Pages 215107 to 215126, Being No. 152306996 for the year 2016, Dipak Bhattacharjee sold, conveyed and transferred land measuring 2.5 (two point five) decimal out of Latika's Property to Serina Bibi, free from all encumbrances and for the consideration mentioned therein.
- 4.23 Sale to Ratna Bhattacharjee: By a Deed of Conveyance dated 27th June, 2016, registered in the Office of the Additional District Sub-Registrar, Rajarhat, New Town, in Book No. I, Volume No. 1523-2016, at Pages 215087 to 215106, Being No. 152307000 for the year 2016, Dipak Bhattacharjee sold, conveyed and transferred land measuring 2.5 (two point five) decimal out of Latika's Property to Ratna Bhattacharjee, free from all encumbrances and for the consideration mentioned therein.
- 4.24 Sale to Rasid Ali Molla: By a Deed of Conveyance dated 4th June, 2018, registered in the Office of the Additional District Sub-Registrar, Rajarhat, New Town, in Book No. I, Volume No. 1523-2018, at Pages 38759 to 38781, Being No. 152300806 for the year 2018, Ratna Bhattacharjee sold, conveyed and transferred land measuring 2.5 (two point five) decimal out of Latika's Property to Rasid Ali Molla, free from all encumbrances and for the consideration mentioned therein.



- 4.25 Fifth Sale to Saswat Developer Private Limited: By a Deed of Conveyance dated 13th December, 2019, registered in the Office of the Additional District Sub-Registrar, Rajarhat, New Town, in Book No. I, Volume No. 1523-2020, at Pages 1973 to 2014, Being No. 152315539 for the year 2019, (1) Jyotsna Bibi (2) Serina Bibi and (3) Rasid Ali Molla joinly sold, conveyed and transferred Latika's Property i.e. land classified as *bagan* (orchard) measuring 7.5 (seven point five) decimal, comprised in R.S./L.R. Dag No. 864, R.S. *Khatian* No. 416, L.R. Khatian Nos. 127, 882, 1105, 1141, 1270, 1342, 1355, 1961, 2914, 2955, 2956, 3013, 3141 and 3142, *Mouza* Kalikapur, J.L. No. 40, Police Station Rajarhat, within the jurisdiction of Patharghata Gram Panchayat, Sub-Registration District Rajarhat, District North 24 Parganas to Saswat Developer Private Limited, the Owner herein, free from all encumbrances and for the consideration mentioned therein.
- 4.26 Ownership of Saswat Developer Private Limited: Pursuant to the above purchases, the Owner, i.e. Saswat Developer Private Limited, became the sole and absolute owner of land classified as *bagan* (orchard) measuring 52.5 (fifty two point five) decimal, comprised in R.S./L.R. Dag No. 864, R.S. *Khatian* No. 416, L.R. *Khatian* No. 1270, *Mouza* Kalikapur, J.L. No. 40, Police Station Rajarhat, within the jurisdiction of Patharghata Gram Panchayat, Sub-Registration District Rajarhat, District North 24 Parganas (Saswat's Mother Property), free from all encumbrances. The Said Land is a part and portion of Saswat's Mother Property and is also the subject matter of the Development Agreement as stated in Clause A (iii) above.
- 4.27 By a Development Agreement dated 6th May, 2023, registered in the Office of the Additional Registrar of Assurances II, Kolkata, in Book No. I, Volume No. 1902-2023, at Pages 188015 to 188049, Being No. 190205946 for the year 2023, the Owner had granted the exclusive right of Development to the Developer in respect of the Said Property pursuant to the sanctioned plan as sanctioned by the concerned statutory authority and commercial exploitation there on the terms and conditions mentioned therein (**Development Agreement**) and the owner had also authorized the Developer to act on behalf of the Owner for causing development work over the Said Property by a Power of Attorney dated 6th May, 2023, registered in the Office of the Additional Registrar of Assurances II,

Tautush

Kolkata, in Book No. I, Volume No. 1902-2023, at Pages 188200 to 188216, Being No. 190205953 for the year 2023 (**Power of Attorney**).

5. Conclusion

- 5.1 Saswat Developer Private Limited, is the sole, absolute and recorded owner of the Said Property out of Saswat's Mother Property as per the available documents and public records available in the government websites and the Owner had granted the exclusive right of development the Developer i.e. Vinayak Realtech Properties LLP with regard to the Said Property pursuant to the sanctioned Plan as sanctioned by the concerned statutory authority.
- 5.2 The searches undertaken by me relates to the encumbrances created by acts of parties and recorded in public records (offline and online).
- 5.3 **Subject To** the observations aforesaid, I am of the opinion that the Owner has a marketable title to the Said Property as per the available records, information and documents.

SCHEDULE ABOVE REFERRED TO [SAID PROPERTY]

Land measuring **36.37** (thirty six point three seven) decimal, more or less, comprised in C.S. *Dag* No. 727, **R.S./L.R.** *Dag* **No. 864**, recorded in R.S. *Khatian* No. 416, **L.R.** *Khatian* **No. 1270**, *Mouza* Kalikapur, J.L. No. 40, *Touzi* No. 173, within the Jurisdiction of Patharghata *Gram Panchayat*, Police Station Rajarhat, Sub-Registration District Rajarhat, New Town, Kolkata-700135, District North 24 Parganas. The detail of the Said Property is tabulated in the Chart below:

Classification	L.R.	R.S.	L.R.	Total Area	Area under
	Dag	Khatian	Khatian	in Dag (in	development
	No.	No.	No.	decimal)	(in decimal)
Bagan	864	416	1270	105	36.37

Date: 18th September, 2024 **Place:** Kolkata

ANNEXURE A

(LIST OF DOCUMENTS PRODUCED)

- 1. R.S. Parcha of Khetranath Bhattacharya.
- 2. Death Certificate of Khetranath Bhattacharya.
- 3. Legal Heirship Certificate of Khetranath Bhattacharya.
- 4. Deed of Conveyance dated 24th March, 1958 registered in the office of Sub Registrar, Cossipore, Dum Dum, in Book No. I, Volume No. 47, at Pages 12 to 23, Being No. 2274 for the year of 1958, Jiban Tara Debi (Debya) and Gita Rani Chakraborty, as Vendors and Sambhu Nath Bhattacharya, Sankar Kumar Bhattacharya, Biswanath Bhattacharya and Rabindra Nath Bhattacharya, as Purchasers.
- 5. Deed of Conveyance dated 31st January, 1984, registered in the office of the Additional District Sub-Registrar, Bidhannagar, in Book No. I, Being No. 839 for the year 1984, Sambhu Nath Bhattacharya, as Vendor and Biswanath Bandyopadhyay, as Purchaser.
- 6. Death Certificate of Latika Bhattacharya.
- 7. Legal Heir Certificate of Latika Bhattacharya.
- 8. Death Certificate of Triguna Charan Bhattacharya.
- 9. Legal Heir Certificate of Triguna Charan Bhattacharya.
- 10. Death Certificate of Rabindra Nath Bhattacharya.
- 11. Legal Heir Certificate of Rabindra Nath Bhattacharya.
- 12. Deed of Conveyance Dated 23rd June, 2004, registered in the office of District Sub Registrar, Barasat, in the Book No. I, Being No. 400 of the year of 2004, Minati Bhattacharya, Mithun Bhattacharya and Piu Bhattacharya, as Vendors and Biswanath Bhattacharya, as Purchaser.
- 13. Deed of Conveyance dated 8th May, 2007, registered in the Office of the District Sub Registrar II, Barasat, in Book No. I, CD Volume No. 5, at Pages 7014 to 7039, Being No. 03693 for the year 2007, Sankar Bhattacharya, *inter alia* as Vendor and Saswat Developer Private Limited, as Purchaser.
- 14. Deed of Conveyance dated 23rd February, 2007 registered in the office of the District Sub Registrar II, Barasat, in Book No. I, Being No. 2475 for the year 2007, Biswanath Bhattacharya *inter alia* as Vendor (through his constituted attorney Anisur Rehman) and Oscar Business Private Limited, as Purchaser.

- 15. Deed of Conveyance dated 12th April, 2007 registered in the office of the District Sub Registrar II, Barasat, in Book No. I, CD Volume No. 4, at Pages 5540 to 5557, Being No. 3028 for the year 2007, Oscar Business Private Limited, as Vendor and Saswat Developer Private Limited, as Purchaser.
- 16. Deed of Conveyance dated 5th March, 2018, registered in the office of the Additional Registrar of Assurance IV, Kolkata, in Book No. I, Volume No. 1904-2018, at Pages 107255 to 107288, Being No. 190402267 for the year 2018, Santi Banerjee, Arup Banerjee and Archana Mondal, as Vendors and Saswat Developer Private Limited, as Purchaser.
- 17. Deed of Conveyance dated 30th April, 2018, registered in the office of District Sub Registrar II, Barasat, in Book No. I, CD Volume No. 5, at Pages 3542 to 3557, Being No. 3507 for the year 2007, Minati Bhattacharjee, Mithun Bhattacharjee and Piu Bhattacharjee, as Vendors and Saswat Developer Private Limited as Purchaser.
- 18. Deed of Conveyance dated 27th June, 2016, registered in the office of the Additional District Sub Registrar, Rajarhat, Newtown, in Book No. I, Volume No. 1523-2016, at Pages 215087 to 215106, Being No. 152307000 for the year 2016, Dipak Bhattacharya, as Vendor and Ratna Bhattacharjee, as Purchaser.
- 19. Deed of Conveyance dated 27th June, 2016, registered in the office of the Additional District Sub Registrar, Rajarhat, Newtown, in Book No. I, Volume No. 1523-2016, at Pages 215067 to 215086, Being No. 152307001 for the year 2016, Dipak Bhattacharya, as Vendor and Jyotsna Bibi, as Purchaser.
- 20. Deed of Conveyance dated 27th June, 2016, registered in the office of the Additional District Sub Registrar, Rajarhat, Newtown, in Book No. I, Volume No. 1523-2016, at Pages 215107 to 215126, Being No. 152306996 for the year 2016, Dipak Bhattacharya, as Vendor and Serina Bibi, as Purchaser.
- 21. Deed of Conveyance dated 4th January, 2018, registered in the office of the Additional District Sub Registrar, Rajarhat, Newtown, in Book No. I, Volume No. 1523-2018, at Pages 38759 to 38781, Being No. 152300806 for the year 2018, Ratana Bhattacharjee, as Vendor and Rashid Ali Molla, as Purchaser.
- 22. Deed of Conveyance dated 13th December, 2019, registered in the office of the Additional District Sub Registrar, Rajarhat, Newtown, in Book No. I, Volume No. 1523-2020, at Pages 1973 to 2014, Being No. 152315539 for the year 2019, Jyotsna

Tautush

Bibi, Rasid Ali Molla, Serina Bibi, as Vendors, Dipak Bhattacharjee, as Confirming Party and Saswat Developer Private Limited, as Purchaser.

- L.R *Parcha* of Saswat Developer Private Limited with regard to L.R. *Khatian* No. 1270.
- 24. Up-to-date khajna Receipt with regard to L.R. Khatian No. 1270.
- 25. Development Agreement dated 6th May, 2023, registered in the office of the Additional Registrar of Assurance II, Kolkata, in Book No. I, Volume No. 1902-2023, at Pages 188015 to 188049, Being No. 190205946 for the year 2023, Saswat Developer Private Limited, as Owner and Vinayak Realtech Properties LLP, as Developer.
- 26. Power of Attorney Dated 6th May, 2023, registered in the office of the Additional Registrar of Assurance II, Kolkata, in Book No. I, Volume No. 1902- 2023, at Pages 188200 to 188216, Being No. 190205953 for the year 2023, Saswat Developer Private Limited, as Grantor and Vinayak Realtech Properties LLP, as Attorney.

ANNEXURE B

(DETAILS OF REGISTRATION OFFICES SEARCHES)

Index- II

Re: R.S./L.R. *Dag* No. 864, recorded in R.S. *Khatian* No. 416, L.R. *Khatian* No. 1270, *Mouza* Kalikapur, J.L. No. 40, *Touzi* No. 173, within the Jurisdiction of Patharghata *Gram Panchayat*, Police Station Rajarhat, Sub-Registration District Rajarhat, New Town, Kolkata-700135, District North 24 Parganas

Index - II

Office of the Registrar of Assurances, Kolkata

Property Details	Period	Entries Found	Receipt No.	Remarks
R.S. <i>Dag</i> No. 864, <i>Mouza</i> Kalikapur, J.L. No. 40, Kolkata-700135, District North 24 Parganas (<i>A.R.A. I</i>)	1994 to 2024	Nil	BB005877 1901019412/202 4	_
L.R. <i>Dag</i> No. 864, <i>Mouza</i> Kalikapur, J.L. No. 40, Kolkata-700135, District North 24 Parganas (<i>A.R.A. I</i>)	1994 to 2024	Entry Found	BB005877 1901019200/202 4	See Annexure B1
R.S. <i>Dag</i> No. 864, <i>Mouza</i> Kalikapur, J.L. No. 40, Kolkata-700135, District North 24 Parganas (<i>A.R.A. II</i>)	1994 to 2024	Entry Found	BB005877 1902019097/202 4	See Annexure B1
L.R. <i>Dag</i> No. 864, <i>Mouza</i> Kalikapur, J.L. No. 40, Kolkata-700135, District North 24 Parganas (<i>A.R.A. II</i>)	1994 to 2024	Entries found	BB005877 1902019097/202 4	See Annexure B1

R.S. Dag No. 864, Mouza	1994 to	Nil	BB005877	-
Kalikapur, J.L. No. 40,	2024		1903014328/202	
Kolkata-700135, District			4	
North 24 Parganas			-	
(A.R.A. III)				
	1001	٦ T • 1	001 (500	
L.R. Dag No. 864, Mouza	1994 to	Nil	O314523	-
Kalikapur, J.L. No. 40,	2024		1903014327/202	
Kolkata-700135, District			4	
North 24 Parganas				
(A.R.A. III)				
R.S. Dag No. 864, Mouza	1994 to	Nil	1904014647/202	
Kalikapur, J.L. No. 40,	2024	1 111	4	-
Kolkata-700135, District	2021		1	
North 24 Parganas				
(A.R.A. IV)				
(21.1(.21.1))				
L.R. Dag No. 864, Mouza	1994 to	Entries	1904014648/202	See Annexure
Kalikapur, J.L. No. 40,	2024	found	4	B1
Kolkata-700135, District				
North 24 Parganas				
(A.R.A. IV)				

Office of the District Sub-Registrar, Barasat & Additional District Sub-Registrar, Bidhan Nagar & Additional District Sub-Registrar, Rajarhat, New Town

Property Details	Period	Entries Found	Receipt No.	Remarks
R.S. Dag No. 864, Mouza	1996 to	Entries	1504008359	See Annexure
Kalikapur, J.L. No. 40,	2024	Found	/2024	B1
Kolkata-700135, District				

Jantush

North 24 Parganas (ADSR Bidhan Nagar)				
L.R. Dag No. 864, Mouza	1996 to	Nil	1504008360/202	
Kalikapur, J.L. No. 40, Kolkata-700135, District North 24 Parganas (ADSR Bidhan Nagar)	2024	1 111	4	-
R.S. <i>Dag</i> No. 864, <i>Mouza</i> Kalikapur, J.L. No. 40, Kolkata-700135, District North 24 Parganas (<i>ADSR Rajarhat</i>)	2012 to 2024	Entries Found	1523011712/202 4	See Annexure B1
L.R. <i>Dag</i> No. 864, <i>Mouza</i> Kalikapur, J.L. No. 40, Kolkata-700135, District North 24 Parganas (<i>ADSR Rajarhat</i>)	2012 to 2024	Entries Found	1523011713/202 4	See Annexure B1
R.S. <i>Dag</i> No. 864, <i>Mouza</i> Kalikapur, J.L. No. 40, Kolkata-700135, District North 24 Parganas (DSR <i>Barasat</i>)	1994 to 2024	Nil	1501039842/202 4 1501039845/202 4	-
L.R. Dag No. 864, Mouza Kalikapur, J.L. No. 40, Kolkata-700135, District North 24 Parganas (DSR Barasat)	1994 to 2024	Nil	1501039842/202 4 1501039847/202 4	-

Note: Originals of all Search Reports are enclosed, collectively marked Annexure B1.

Tautush

ANNEXURE C

(BLOCK LAND AND LAND REFORMS OFFICE, RAJARHAT)

Online Plot Information with regard to **R.S./L.R.** *Dag* **No. 864**, recorded in R.S. *Khatian* No. 416, **L.R.** *Khatian* **No. 1270**, *Mouza* Kalikapur, J.L. No. 40, *Touzi* No. 173, within the Jurisdiction of Patharghata *Gram Panchayat*, Police Station Rajarhat, Sub-Registration District Rajarhat, New Town, Kolkata-700135, District North 24 Parganas.

Note: Printout of the Online Plot Information is enclosed, marked Annexure C1.

ANNEXURE D

(Central Registry of Securitisation Asset Reconstruction and Security Interest of India)

No charge has been found with regard to **R.S./L.R.** *Dag* **No.** 864, *Mouza* Kalikapur, J.L. No. 40, Police Station Rajarhat, Kolkata-700135, District North 24 Parganas.

Note: Printout of the Online Asset Based Search Report is enclosed, marked Annexure D1.

ANNEXURE E

(Registrar of Companies, West Bengal)


No charge has been created by the Owner or the Developer with regard to **R.S./L.R.** *Dag* **No. 864**, *Mouza* Kalikapur, J.L. No. 40, Police Station Rajarhat, Kolkata-700135, District North 24 Parganas.

Note: Printout of the Online ROC Search Report is enclosed, marked Annexure E1.

INDEX SEARCH REPORT


Registry Office	:	R.A.Kolkata	File No.	:	
Index	:	II	Reg.	:	
Name/Premises	:	R.S./L.R. <i>Dag</i> No. 864, <i>Mouza</i> Kalikapur, J.L. No. 40, Police Station Rajarhat	Searched by	:	Ranjit Chakraborty
Year	:	1994-2024	Dated	:	24 th June, 2024

YEAR	REMARKS	BOOK NO.	VOL. NO.	PAGES	DEED NO.	YEAR	INITIAL
1994	Damage						
1995	Damage						
1996	Damage					1	
1997	Damage						
1998	Damage						
2000	Damage						
2001	Damage						
2002	Search by Registry office Staff						
2003	Search by Registry office Staff						
2004	Search by Registry office Staff				1		
2005	Search by Registry office Staff						
2006	Search by Registry office Staff						
2007	Search by Registry office Staff						
2008	Search by Registry office Staff						
2009	Search by Registry office Staff						



2010	Search by Registry office			
2011	Staff Search by Barietry office	 		
	Registry office Staff			
2012	Search by Registry office Staff			
2013	Search by Registry office Staff			
2014	Search by Registry office Staff			
2015	Search by Registry office Staff			
2016	Search by Registry office Staff			
2017	Search by Registry office Staff			
2018	Search by Registry office Staff			
2019	Search by Registry office Staff			
2020	Search by Registry office Staff			
2021	Search by Registry office Staff			
2022	Search by Registry office Staff			
2023	Search by Registry office Staff			
2024	Search by Registry office Staff			

(Ranjit Chakraborty)



Vest Bengal Form No. 1556

[New Rule Form No. 19 (Appendix)-I)]

No. REGN BB 005877

Receipt for Fees Deposited for Search or Inspection

-		
1.	Serial Number of application	34727
2.	Date of application	3116177
3.	Search for the year (s)	121n - 02
4.	Name of office to which the record	to be searched or inspected relates
5.	Name of person or property to be s	earched
1	Nature of document	~
7.	the case of registered document)	d (year, number, book, volume and page in
-	P13LR	1864 Di Ribalt
8.		& church
9.	Fees paid under Article — (1) (i)	157
	(1) (i) (2) (ii)	2
-		
-	States Street	Registrar of
K	Kolkata-56	- 21-



Goverment of West Bengal Office of the KOLKATA (A.R.A. - I) Receipt for fees deposited for Search Form - 1556

Date of Application: 24-06-2024


Serial No of Application	1901019	411/2024	Search No	1901019412/2024
Search for the Years	From 2019 To 2024		Record Available	From 10/11/2008 onwards
Property to be Searched	District: I	North 24-Parganas,	PS: Rajarhat, Mouza: Kali	kapur, Plot No: RS- 00864
-From whom Received	RC			
Grees Paid under Articles	F1(i) 2 /	- F1(ii) 5	5 /-	

Search Result:

No Record Found

(Mr Pradipta Kishore Guha) A.R.A. - I KOLKATA OFFICE OF THE A.R.A. - I KOLKATA





Goverment of West Bengal Office of the KOLKATA (A.R.A. - I) Receipt for fees deposited for Search

Form - 1556

Date of Application: 21-06-2024


0	Serial No of Application	1901019199/2024	Search No	1901019200/2024			
	Search for the Years	From 2019 To 2024	Record Available	From 10/11/2008 onwards			
-	Property to be Searched	District: North 24-Parganas, PS: Rajarhat, Mouza: Kalikapur, Plot No: LR- 00864					
U	From whom Received	RC					

Fees Paid under Articles F1(i) 2 /- F1(ii) 5 /-

Search Result:

1	SI.No.	Property Location	Property Type & Transaction	Plot & Khatian No and Zone	Area of Property
-	1	District: North 24-Parganas, PS; Rajarhat, Mouza: Kalikapur, Gram Panchayat: PATHARGHATA,	Property Type: Land Transaction: [0403] Lease, Lease	Plot No : LR-864 Khatian: 882	Area of Land : 1.60417 decimal (700 Sqft)
-	Deed Details :		Deed No: I-190106238/2019, Query No: 19010001627929/2019, Serial No: 1901006387/2019, Page: 301156 - 301191, Date of Registration: 15/11/2019, Date of Completion: 19/11/2019, Date of Delivery: 03/12/2019		

(Mr Pradipta Kishore Guha) A.R.A. - I KOLKATA OFFICE OF THE A R.A. - I KOLKATA



Goverment of West Bengal Office of the KOLKATA (A.R.A. - II) Receipt for fees deposited for Search

Form - 1556

Date of Application: 21-06-2024

Serial No of Application	1902019097/202	24 Search No	1902019097/2024
Search for the Years	From 2007 To 20	024 Record Available	From 10/11/2008 onwards
Property to be Searched	District: North 24	I-Parganas, PS: Rajarhat, Mouza: Kal	ikapur, Plot No: RS- 00864
Jrom whom Received	R Chakraborty		
Fees Paid under Articles	F1(i) 2/-	F1(ii) 17 /-	

Fees Paid under Articles F1(i) 2 /-

Search Result:

CCCCCCCCCCCC

-SI.No.	Property Location	Property Type & Transaction	Plot & Khatian No and Zone	Area of Property	
	District: North 24-Parganas, PS; Rajarhat, Mouza: Kalikapur, PATHARGHATA	Property Type: Land Transaction: Sale, Sale Document	Plot No : RS-864 Khatian: 420	Area of Land : 1 Katha, 14 Chatak, (1 Katha,14 Chatak)	
Deed D	Details :	Deed No: I-190205962/2013, Query 190205965/2013, Page: 7246 - 726 Completion: 04/05/2013, Date of De	1, Date of Registration:	13, Serial No: 30/04/2013, Date of	
2	District: North 24-Parganas, PS; Rajarhat, Mouza: Kalikapur, PATHARGHATA	Property Type: Land Transaction: Sale, Sale Document	Plot No : RS-864 Khatian: 418	Area of Land : 1 Katha, 14 Chatak, (1 Katha,14 Chatak)	
Deed	Details :	Deed No: I-190205964/2013, Quen 190205959/2013, Page: 7273 - 728 Completion: 04/05/2013, Date of De	8, Date of Registration:	13, Serial No: 30/04/2013, Date of	
	B District: North 24-Parganas, PS; Rajarhat, Mouza: Kalikapur, PATHARGHATA	Property Type: Land Transaction: Sale, Sale Document	Plot No : RS-864 Khatian: 416	Area of Land : 1 Katha 12 Chatak, (1 Katha,12 Chatak)	
Deed Details :		Deed No: I-190205960/2013, Query No: 1902012325 /2013, Serial No: 190205966/2013, Page: 7181 - 7196, Date of Registration: 30/04/2013, Date of Completion: 04/05/2013, Date of Delivery: 06/05/2013			
	4 District: North 24-Parganas, PS; Rajarhat, Mouza: Kalikapur, PATHARGHATA	Property Type: Land Transaction: Sale, Sale Document	Plot No : RS-864 Khatian: 420	Area of Land : 1 Katha 12 Chatak, (1 Katha,12 Chatak)	
Deed	Details :	Deed No: I-190205963/2013, Query No: 1902012326 /2013, Serial No: 190205962/2013, Page: 7838 - 7853, Date of Registration: 30/04/2013, Date of Completion: 06/05/2013, Date of Delivery: 06/05/2013			



(Mr Satyajit Biswas)

A.R.A. - II KOLKATA OFFICE OF THE A.R.A. - II KOLKATA

e de la **Constante de la Constante de la Consta A ser a ser a la constante de la A ser a ser a la constante de la**

and the second second

Design of Street

· . .

Goverment of West Bengal Office of the KOLKATA (A.R.A. - II) Receipt for fees deposited for Search

Form - 1556


Date of Application: 21-06-2024


Serial No of Application	1902019096/2024	Search No	1902019096/2024
Search for the Years	From 2007 To 2024	Record Available	From 10/11/2008 onwards
roperty to be Searched	District: North 24-Parganas, F	S: Rajarhat, Mouza: Kalik	apur, Plot No: LR- 00864
⊖From whom Received	R Chakraborty		
Fees Paid under Articles	F1(i) 2/- F1(ii) 17	' /-	

Search Result:

SI.No.	Property Location	Property Type & Transaction	Plot & Khatian No and Zone	Area of Property	
1	District: North 24-Parganas, PS; Rajarhat, Mouza: Kalikapur, Gram Panchayat: PATHARGHATA,	Property Type: Land Transaction: [0110] Sale, Development Agreement or Construction agreement	Plot No : LR-864 Khatian: 1270	Area of Land : 23.25 decimal	
Deed D	etails :	Deed No: I-190205947/2023, Query 1902006904/2023, Page: 188050 - of Completion: 11/05/2023,	y No: 19022001136206/ 188084, Date of Registr	2023, Serial No: ration: 06/05/2023, Date	
2	District: North 24-Parganas, PS; Rajarhat, Mouza: Kalikapur, Gram Panchayat: PATHARGHATA,	Property Type: Land Transaction: [0110] Sale, Development Agreement or Construction agreement	Plot No : LR-864 Khatian: 3746	Area of Land : 5 decimal	
Deed D	etails :	Deed No: I-190205947/2023, Quer 1902006904/2023, Page: 188050 - of Completion: 11/05/2023,	y No: 19022001136206/ 188084, Date of Regist	2023, Serial No: ration: 06/05/2023, Date	
3	District: North 24-Parganas, PS; Rajarhat, Mouza: Kalikapur, Gram Panchayat: PATHARGHATA,	Property Type: Land Transaction: [0110] Sale, Development Agreement or Construction agreement	Plot No : LR-864 Khatian: 1270	Area of Land : 36.37 decimal	
Deed D	Details :	Deed No: I-190205946/2023, Quer 1902006903/2023, Page: 188015 - of Completion: 11/05/2023,	y No: 19022001137255/ 188049, Date of Regist	/2023, Serial No: ration: 06/05/2023, Dat	
	District: North 24-Parganas, PS; Rajarhat, Mouza: Kalikapur, Gram Panchayat: PATHARGHATA,	Property Type: Land Transaction: [0138] Sale, Development Power of Attorney after Registered Development Agreement	Plot No : LR-864 Khatian: 1270	Area of Land : 36.37 decimal	
Deed [Details :	Deed No: I-190205953/2023, Quer 1902006907/2023, Page: 188200 of Completion: 11/05/2023,	ry No: 19028001139019 - 188216, Date of Regist	/2023, Serial No: tration: 06/05/2023, Dat	
	5 District: North 24-Parganas, PS; Rajarhat, Mouza: Kalikapur, Gram Panchayat: PATHARGHATA,	Property Type: Land Transaction: [0138] Sale, Development Power of Attorney after Registered Development Agreement	Plot No : LR-864 Khatian: 1270	Area of Land : 23.25 decimal	
Deed	Details :	Deed No: I-190205952/2023, Query No: 19028001139043/2023, Serial No: 1902006908/2023, Page: 188183 - 188199, Date of Registration: 06/05/2023, Date of Completion: 11/05/2023,			
6 District: North 24-Parganas, PS; Rajarhat, Mouza: Kalikapur, Gram Panchayat: PATHARGHATA,		Property Type: Land Transaction: [0138] Sale, Development Power of Attorney after Registered Development Agreement	Plot No : LR-864 Khatian: 3746	Area of Land : 5 decimal	
Deed Details :		Deed No: I-190205952/2023, Query No: 19028001139043/2023, Serial No: 1902006908/2023, Page: 188183 - 188199, Date of Registration: 06/05/2023, Date of Completion: 11/05/2023,			

Int. Repairing the set with





Goverment of West Bengal Office of the KOLKATA (A.R.A. - III) Receipt for fees deposited for Search Form - 1556


Date of Application: 25-06-2024

Serial No of Application	pplication 1903014328/202			Search No	1903014328/2024	
Search for the Years	From	n 2019 To	2024	Record Available	From 01/01/1900	onwards
F_perty to be Searched	rched District: North 24-Parganas, PS: Rajarhat, Mouza: Kalikapur, Plot No: RS- 008					
Form whom Received R Chakraborty		1				
Fres Paid under Articles	F1(i)	2 /-	F1(ii) 5/	5		

Crch Result:

No Record Found

(Mr Samar Kumar Pramanick) A.R.A. - III KOLKATA A ROFICE OF THE A.R.A. - III KOLKATA



A.R. S. S. S. M. A. Market M. A.

Goverment of West Bengal Office of the KOLKATA (A.R.A. - III) Receipt for fees deposited for Search Form - 1556


Date of Application: 25-06-2024

Serial No of Application	1903	3014327/20)24	Search No	1903014327/2024	4
Search for the Years	From	n 2019 To 2	2024	Record Available	From 01/01/1900	onwards
I perty to be Searched	Dist	rict: North 2	4-Parganas, P	S: Rajarhat, Mouza: Kali	kapur, Plot No: LR- 00	0864
Form whom Received	RC	hakraborty				
Fees Paid under Articles	F1(i)	2/-	F1(ii) 5/			

Sirch Result:

No Record Found

(Mr Samar Kumar Pramanick) A.R.A. - III KOLKATA A.R.A. - III KOLKATA III



Goverment of West Bengal Office of the KOLKATA (A.R.A. - IV) Receipt for fees deposited for Search Form - 1556

Date of Application: 24-06-2024

Serial No of Application1904014647/2024Search No1904014647/2024earch for the YearsFrom 2015 To 2024Record AvailableFrom 29/08/2015 onwardsroperty to be SearchedDistrict: North 24-Parganas, PS: Rajarhat, Mouza: Kalikapur, Plot No: RS- 00864From whom ReceivedF1(i) 2 /-F1(ii) 9 /-

parch Result:

No Record Found

(Mr Pradipta Kishore Guha) A.R.A. - IV KOLKATA OFFICE OF THE A.R.A. - IV KOLKATA

Goverment of West Bengal Office of the KOLKATA (A.R.A. - IV)

Receipt for fees deposited for Search

Form - 1556

Date of Application: 24-06-2024

Serial No of Application	190	4014648/2	2024	Search No	1904014648/2024
Search for the Years	Fror	n 2015 To	2024	Record Available	From 29/08/2015 onwards
Uroperty to be Searched	Dist	rict: North	24-Parganas	s, PS: Rajarhat, Mouza: Kalil	kapur, Plot No: LR- 00864
From whom Received		HAKRAB			
cees Paid under Articles	F1(i)	2 /-	F1(ii)	9 /-	

earch Result:

I.No.	Property Location	Property Type & Transaction	Plot & Khatian No and Zone	Area of Property
	District: North 24-Parganas, PS; Rajarhat, Mouza: Kalikapur, Gram Panchayat: PATHARGHATA,	Property Type: Land Transaction: [0903] Declaration, Cancellation of Agreement / Declaration	Plot No : LR-864 Khatian: 416	Area of Land : 8.75 decimal
ed D	etails :	Deed No: I-190407183/2016, Query 1904006653/2016, Page: 264154 - of Completion: 01/08/2016, Date of	264191, Date of Registr	2016, Serial No: ation: 30/07/2016, Date
2	District: North 24-Parganas, PS; Rajarhat, Mouza: Kalikapur, Gram Panchayat: PATHARGHATA,	Property Type: Land Transaction: [0101] Sale, Sale Document	Plot No : LR-864 Khatian: 472	Area of Land : 11.25 decimal
aed D	etails :	Deed No: I-190402267/2018, Query 1904002153/2018, Page: 107255 - of Completion: 15/03/2018, Date of	107288, Date of Registr	2018, Serial No: ation: 06/03/2018, Date

(Mr Pradipta Kishore Guha) A.R.A. - IV KOLKATA OFFICE OF THE A.R.A. - IV KOLKATA

CACCOLLECTER COLLECTER COL

10.00

Goverment of West Bengal Office of the BIDHAN NAGAR (A.D.S.R.) Receipt for fees deposited for Search

Form - 1556

Date of Application: 21-06-2024

59/2024 Search No 1504008359/2024	
To 2024 Record Available From 30/11/2007	onwards
orth 24-Parganas, PS: Rajarhat, Mouza: Kalikapur, Plot No: RS- 00	0864
	To 2024 Record Available From 30/11/2007 orth 24-Parganas, PS: Rajarhat, Mouza: Kalikapur, Plot No: RS- 00

Fees Paid under Articles F1(i) 2 /- F1(ii) 28 /-


Search Result:

SI.No.	Property Location	Property Type & Transaction	Plot & Khatian No and Zone	Area of Property
	District: North 24-Parganas, PS; Rajarhat, Mouza: Kalikapur, PATHARGHATA	Property Type: Land Transaction: Sale, Sale Document	Plot No : RS-864 Khatian:	Area of Land : 5.25 Decimal,
Deed D	etails :	Deed No: I-150400884/2010, Query 150400847/2010, Page: 4338 - 435 Completion: 02/02/2010, Date of D	0, Date of Registration:	10, Serial No: 02/02/2010, Date of
2	District: North 24-Parganas, PS; Rajarhat, Mouza: Kalikapur, PATHARGHATA	Property Type: Land Transaction: Sale, Sale Document	Plot No : RS-864 Khatian:	Area of Land : 2 Katha, 14 Chatak, (2 Katha,14 Chatak)
Deed D	etails :	Deed No: I-150407862/2010, Query 150407782/2010, Page: 5924 - 593 Completion: 02/08/2010, Date of De	4. Date of Registration:	10, Serial No: 02/08/2010, Date of
3	District: North 24-Parganas, PS; Rajarhat, Mouza: Kalikapur, PATHARGHATA	Property Type: Land Transaction: Sale, Sale Document	Plot No : RS-864 Khatian:	Area of Land : 2 Katha, (2 Katha)
Deed D	etails :	Deed No: I-150402179/2012, Query 150402367/2012, Page: 14725 - 14 Completion: 22/02/2012, Date of De	738, Date of Registratio	12, Serial No: on: 22/02/2012, Date of

(Mrs Sukanya Talukdar) A.D.S.R. BIDHAN NAGAR OFFICE OF THE A.D.S.R. BIDHAN NAGAR



- 31-



Goverment of West Bengal Office of the BIDHAN NAGAR (A.D.S.R.) Receipt for fees deposited for Search Form - 1556

Date of Application: 21-06-2024


Serial No of Application	1504008360/2024	Search No	1504008360/2024
Search for the Years	From 1996 To 2024	Record Available	From 30/11/2007 onwards
Property to be Searched	District: North 24-Parganas, P	S: Rajarhat, Mouza: Kali	kapur, Plot No: LR- 00864
CFrom whom Received	D K Pal		
Fees Paid under Articles	F1(i) 2/- F1(ii) 28	1-	

Search Result:

No Record Found

(Mrs Sukanya Talukdar) A.D.S.R. BIDHAN NAGAR OFFICE OF THE A.D.S.R. BIDHAN NAGAR





Goverment of West Bengal Office of the RAJARHAT (A.D.S.R.) Receipt for fees deposited for Search Form - 1556

Date of Application: 21-06-2024

Serial No of Application	1523011712/2024	Search No	1523011712/2024
Search for the Years	From 2012 To 2024	Record Available	From 22/11/2012 onwards
Uroperty to be Searched	District: North 24-Parganas, F	S: Rajarhat, Mouza: Kalil	kapur, Plot No: RS- 00864
From whom Received	D K Pal		

Cees Paid under Articles F1(i) 2 /-

F1(ii) 12 /-

earch Result:

UI.No.	Property Location	Property Type & Transaction	Plot & Khatian No and Zone	Area of Property
	District: North 24-Parganas, PS; Rajarhat, Mouza: Kalikapur, PATHARGHATA	Property Type: Land Transaction: Sale, Sale Document	Plot No : RS-864 Khatian: 1700	Area of Land : 5 Chatak, 21 Sq. Ft., (5 Chatak,21 Sqft)
eed D	etails :	Deed No: I-152306857/2014, Query 152307493/2014, Page: 3679 - 369 Completion: 19/06/2014, Date of De	5, Date of Registration:	
2	District: North 24-Parganas, PS; Rajarhat, Mouza: Kalikapur, PATHARGHATA	Property Type: Land Transaction: Sale, Sale Document	Plot No : RS-864 Khatian: 1444	Area of Land : 5 Decimal,
eed D	etails :	Deed No: I-152313356/2014, Query	No: 1523025166 /20	14, Serial No:

Deed No: I-152313356/2014, Query No: 1523025166 /2014, Serial No: 152314639/2014, Page: 2581 - 2591, Date of Registration: 03/12/2014, Date of Completion: 03/12/2014, Date of Delivery: 08/12/2014




(Mr Sanjoy Basak) A.D.S.R. RAJARHAT OFFICE OF THE A.D.S.R. RAJARHAT




Goverment of West Bengal Office of the RAJARHAT (A.D.S.R.) Receipt for fees deposited for Search Form - 1556

Date of Application: 21-06-2024


Serial No of Application 1523011713		Si/2024 Search No		152	1523011713/2024	
Search for the Years F	rom 2012 T	6 2024 Record Available From		om 22/11	/2012 onwards	
roperty to be Searched D	istrict: Nort	h 24-Parganas, PS: I	Rajarhat, Mo	ouza: Kalikapur,	Plot No:	LR-00864
From whom Received) K Pal				3/	
Sees Paid under Articles F1(i) 2 /-	F1(ii) 12 /-			18	$(\mathbf{M}) \bullet$
earch Result:					16	
I.No. Property Location		Property Type & Tr	ransaction	Plot & Khatian and Zone	No A	rea of Property
1 District: North 24-Parganas Rajarhat, Mouza: Kalikapur, Panchayat: PATHARGHAT,	Gram	Property Type: Land Transaction: [0110] Sa Development Agreeme Construction agreeme	ent or	Plot No : LR-864 Khatian: 416		rea of Land : 8.75 ecimal
eed Details :		Deed No: I-152312385 1523012856/2015, Pa of Completion: 23/11/2	ge: 186673 -	186726, Date of F	Registratio	
2 District: North 24-Parganas Rajarhat, Mouza: Kalikapur, Panchayat: PATHARGHAT,	, Gram	Property Type: Land Transaction: [0138] Sa Development Power o after Registered Devel Agreement	f Attorney	Plot No : LR-864 Khatian: 416		rea of Land : 8.75 ecimal
eed Details :		Deed No: I-152312921/2015, Query No: 15231000339476/2015, Serial No: 1523013341/2015, Page: 201997 - 202038, Date of Registration: 01/12/2015, Date of Completion: 07/12/2015, Date of Delivery: 04/02/2016				
3 District: North 24-Parganas Rajarhat, Mouza: Kalikapur, Panchayat: PATHARGHAT.	, Gram	Property Type: Land Transaction: [0101] Sa Document	ale, Sale	Plot No : LR-864 Khatian: 416		rea of Land : 2.5 ecimal
Ceed Details :		Deed No: I-152307000 1523007231/2016, Pa of Completion: 29/06/2	ge: 215087 -	215106, Date of F	Registratio	
4 District: North 24-Parganas Rajarhat, Mouza: Kalikapur, Panchayat: PATHARGHAT	, Gram	Property Type: Land Transaction: [0101] Sa Document	ale, Sale	Plot No : LR-864 Khatian: 416	5000	rea of Land : 2.5 ecimal
Ceed Details :		Deed No: I-152306996 1523007230/2016, Pa of Completion: 29/06/2	ge: 215107 -	215126, Date of F	Registratio	
5 District: North 24-Parganas Rajarhat, Mouza: Kalikapur, Panchayat: PATHARGHAT	, Gram	Property Type: Land Transaction: [0101] Sa Document	ale, Sale	Plot No : LR-864 Khatian: 416		rea of Land : 2.5 ecimal
Deed Details :		Deed No: I-15230700 1523007232/2016, Pa of Completion: 29/06/2	ge: 215067 -	215086, Date of F	Registratio	
 6 District: North 24-Parganas Rajarhat, Mouza: Kalikapur, Panchayat: PATHARGHAT, 	, Gram	Property Type: Land Transaction: [0101] Sa Document	ale, Sale	Plot No : LR-864 Khatian: 1526		rea of Land : 3.3 ecimal (2 Katha)
Deed Details :		Deed No: I-152308515 1523008833/2016, Pa of Completion: 10/08/2	ge: 262402 -	262421, Date of F	Registratio	
 7 District: North 24-Parganas Rajarhat, Mouza: Kalikapur, Panchayat: PATHARGHAT, 700135 	, Gram	Property Type: Land Transaction: [0101] Sa Document	ale, Sale	Plot No : LR-864 Khatian: 416		rea of Land : 2.5 ecimal
eed Details :		Deed No: I-152300806 1523000540/2018, Pa Completion: 01/02/201	ge: 38759 - 3			
8 District: North 24-Parganas Rajarhat, Mouza: Kalikapur, Panchayat: PATHARGHAT	Gram	Property Type: Land Transaction: [0101] Sa Document	ale, Sale	Plot No : LR-864 Khatian: 387		rea of Land : 2 ecimal
		-34-			and the second s	




eed Details :	Deed No: I-152304096/2018, Que 1523004240/2018, Page: 149652 of Completion: 17/04/2018,		
9 District: North 24-Parganas, PS; Rajarhat, Mouza: Kalikapur, Gram Panchayat: PATHARGHATA,	Property Type: Land Transaction: [0101] Sale, Sale Document	Plot No : LR-864 Khatian: 127	Area of Land : 0.535714 decimal Area of Structure: 100 Sq Ft
Deed Details :	Deed No: I-152315539/2019, Que 1523016174/2019, Page: 1973 - 3 Completion: 02/01/2020,		2/2019, Serial No:
10 District: North 24-Parganas, PS; Rajarhat, Mouza: Kalikapur, Gram Panchayat: PATHARGHATA,	Property Type: Land Transaction: [0101] Sale, Sale Document	Plot No : LR-864 Khatian: 882	Area of Land : 0.535714 decimal Area of Structure: 100 Sg Ft
eed Details :	Deed No: I-152315539/2019, Que 1523016174/2019, Page: 1973 - 3 Completion: 02/01/2020,		2/2019, Serial No:
11 District: North 24-Parganas, PS; Rajarhat, Mouza: Kalikapur, Gram Panchayat: PATHARGHATA,	Property Type: Land Transaction: [0101] Sale, Sale Document	Plot No : LR-864 Khatian: 1105	Area of Land : 0.535714 decimal Area of Structure: 100 Sq Ft
Deed Details :	Deed No: I-152315539/2019, Que 1523016174/2019, Page: 1973 - 3 Completion: 02/01/2020,		
12 District: North 24-Parganas, PS; Rajarhat, Mouza: Kalikapur, Gram Panchayat: PATHARGHATA,	Property Type: Land Transaction: [0101] Sale, Sale Document	Plot No : LR-864 Khatian: 1141	Area of Land : 0.535714 decimal Area of Structure: 100 Sg Ft
Deed Details :	Deed No: I-152315539/2019, Que 1523016174/2019, Page: 1973 - 3 Completion: 02/01/2020,		
13 District: North 24-Parganas, PS; Rajarhat, Mouza: Kalikapur, Gram Panchayat: PATHARGHATA,	Property Type: Land Transaction: [0101] Sale, Sale Document	Plot No : LR-864 Khatian: 1270	Area of Land : 0.535714 decimal Area of Structure: 10 Sq Ft
eed Details :	Deed No: I-152315539/2019, Que 1523016174/2019, Page: 1973 - Completion: 02/01/2020,	ery No: 1523000174568 2014, Date of Registrati	2/2019, Serial No: on: 24/12/2019, Date of
14 District: North 24-Parganas, PS; Rajarhat, Mouza: Kalikapur, Gram Panchayat: PATHARGHATA,	Property Type: Land Transaction: [0101] Sale, Sale Document	Plot No : LR-864 Khatian: 1342	Area of Land : 0.535714 decimal Area of Structure: 10 Sg Ft
Deed Details :	Deed No: I-152315539/2019, Que 1523016174/2019, Page: 1973 - Completion: 02/01/2020,	ery No: 1523000174568 2014, Date of Registrati	2/2019, Serial No:
15 District: North 24-Parganas, PS; Rajarhat, Mouza: Kalikapur, Gram Panchayat: PATHARGHATA,	Property Type: Land Transaction: [0101] Sale, Sale Document	Plot No : LR-864 Khatian: 3141	Area of Land : 0.535714 decimal Area of Structure: 10 Sq Ft
ped Details :	Deed No: I-152315539/2019, Qu 1523016174/2019, Page: 1973 - Completion: 02/01/2020,		2/2019, Serial No:
16 District: North 24-Parganas, PS; Rajarhat, Mouza: Kalikapur, Gram Panchayat: PATHARGHATA,	Property Type: Land Transaction: [0101] Sale, Sale Document	Plot No : LR-864 Khatian: 3142	Area of Land : 0.535718 decimal Area of Structure: 10 Sq Ft
Jeed Details :	Deed No: I-152315539/2019, Qu 1523016174/2019, Page: 1973 - Completion: 02/01/2020,		
17 District: North 24-Parganas, PS; Rajarhat, Mouza: Kalikapur, Gram Panchayat: PATHARGHATA,	Property Type: Land Transaction: [0101] Sale, Sale Document	Plot No : LR-864 Khatian: 1355	Area of Land : 0.535714 decimal Area of Structure: 10 Sq Ft
Deed Details :	Deed No: I-152315539/2019, Qu 1523016174/2019, Page: 1973 - Completion: 02/01/2020,		
18 District: North 24-Parganas, PS;	Property Type: Land Transaction: [0101] Sale, Sale	Plot No : LR-864 Khatian, 1961	Area of Land : 0.535714 decimal



Seed Details :	Deed No: I-152315539/2019, Que 1523016174/2019, Page: 1973 - 3 Completion: 02/01/2020,	ery No: 1523000174568 2014, Date of Registratio	2/2019, Serial No: on: 24/12/2019, Date of
19 District: North 24-Parganas, PS; Rajarhat, Mouza: Kalikapur, Gram Panchayat: PATHARGHATA,	Property Type: Land Transaction: [0101] Sale, Sale Document	Plot No : LR-864 Khatian: 2914	Area of Land : 0.535714 decimal Area of Structure: 100 Sg Ft
Deed Details :	Deed No: I-152315539/2019, Que 1523016174/2019, Page: 1973 - 2 Completion: 02/01/2020,		2/2019, Serial No:
20 District: North 24-Parganas, PS; Rajarhat, Mouza: Kalikapur, Gram Panchayat: PATHARGHATA,	Property Type: Land Transaction: [0101] Sale, Sale Document	Plot No : LR-864 Khatian: 2955	Area of Land : 0.535714 decimal Area of Structure: 100 Sq Ft
eed Details :	Deed No: I-152315539/2019, Que 1523016174/2019, Page: 1973 - 2 Completion: 02/01/2020,		2/2019, Serial No:
21 District: North 24-Parganas, PS; Rajarhat, Mouza: Kalikapur, Gram Panchayat: PATHARGHATA,	Property Type: Land Transaction: [0101] Sale, Sale Document	Plot No : LR-864 Khatian: 2956	Area of Land : 0.535714 decimal Area of Structure: 100 Sq Ft
Deed Details :	Deed No: I-152315539/2019, Que 1523016174/2019, Page: 1973 - 2 Completion: 02/01/2020,	ery No: 1523000174568 2014, Date of Registratio	2/2019, Serial No: on: 24/12/2019, Date of
22 District: North 24-Parganas, PS; Rajarhat, Mouza: Kalikapur, Gram Panchayat: PATHARGHATA,	Property Type: Land Transaction: [0101] Sale, Sale Document	Plot No : LR-864 Khatian: 3013	Area of Land : 0.535714 decimal Area of Structure: 100 Sq Ft
Deed Details :	Deed No: I-152315539/2019, Que 1523016174/2019, Page: 1973 - 2 Completion: 02/01/2020,		2/2019, Serial No:
 23 District: North 24-Parganas, PS; Rajarhat, Mouza: Kalikapur, Gram Panchayat: PATHARGHATA, 	Property Type: Land Transaction: [0101] Sale, Sale Document	Plot No : LR-864 Khatian: 882	Area of Land : 6.6 decimal
Deed Details :	Deed No: I-152300910/2020, Que 1523000886/2020, Page: 48962 - Completion: 04/02/2020,		
 24 District: North 24-Parganas, PS; Rajarhat, Mouza: Kalikapur, Gram Panchayat: PATHARGHATA, 	Property Type: Land Transaction: [0101] Sale, Sale Document	Plot No : LR-864 Khatian: 3141	Area of Land : 1.65 decimal (1 Katha)
Deed Details :	Deed No: I-152302279/2020, Que 1523002342/2020, Page: 105990 of Completion: 05/03/2020,		
25 District: North 24-Parganas, PS; Rajarhat, Mouza: Kalikapur, Gram Panchayat: PATHARGHATA,	Property Type: Land Transaction: [0101] Sale, Sale Document	Plot No : LR-864 Khatian: 3142	Area of Land : 1.65 decimal (1 Katha)
Deed Details :	Deed No: I-152302279/2020, Que 1523002342/2020, Page: 105990 of Completion: 05/03/2020,		
 26 District: North 24-Parganas, PS; Rajarhat, Mouza: Kalikapur, Gram Panchayat: PATHARGHATA, 	Property Type: Land Transaction: [0101] Sale, Sale Document	Plot No : LR-864 Khatian: 1270	Area of Land : 6.25 decimal
Deed Details :	Deed No: I-152305547/2021, Que 1523005586/2021, Page: 281634 of Completion: 07/07/2021,		
27 District: North 24-Parganas, PS; Rajarhat, Mouza: Kalikapur, Gram Panchayat: PATHARGHATA,	Property Type: Land Transaction: [0110] Sale, Development Agreement or Construction agreement	Plot No : LR-864 Khatian: 1141	Area of Land : 5 decimal
ed Details :	Deed No: I-152300518/2022, Que 1523016230/2021, Page: 26810 - Completion: 18/01/2022,		
28 District: North 24-Parganas, PS; Rajarhat, Mouza: Kalikapur, Gram Panchayat: PATHARGHATA,	Property Type: Land Transaction: [0110] Sale, Development Agreement or Construction agreement	Plot No : LR-864 Khatian: 2955	Area of Land : 3 decimal
Seed Details :	Deed No: I-152300518/2022, Que 1523016230/2021, Page: 26810 - Completion: 18/01/2022,		
29 District: North 24-Parganas, PS; Rajarhat, Mouza: Kalikapur, Gram Panchayat: PATHARGHATA,	Property Type: Land Transaction: [0101] Sale, Sale Document	Plot No : LR-864 Khatian: 882	Area of Land : 5.8485 decimal
	-36-		



	Martines. But		
Weed Details :	Deed No: I-152308377/2021, Que 1523008410/2021, Page: 350391 of Completion: 17/08/2021,	ery No: 1523200138833 - 350417, Date of Regi	0/2021, Serial No: stration: 11/08/2021, Date
30 District: North 24-Parganas, PS; Rajarhat, Mouza: Kalikapur, Gram Panchayat: PATHARGHATA,	Property Type: Land Transaction: [0101] Sale, Sale Document	Plot No : LR-864 Khatian: 157	Area of Land : 2.625 decimal
Geed Details :	Deed No: I-152310287/2021, Que 1523010292/2021, Page: 428327 of Completion: 10/09/2021,	ery No: 1523200163436 - 428351, Date of Regi	3/2021, Serial No: stration: 06/09/2021, Date
31 District: North 24-Parganas, PS; Rajarhat, Mouza: Kalikapur, Gram Panchayat: PATHARGHATA,	Property Type: Land Transaction: [0101] Sale, Sale Document	Plot No : LR-864 Khatian: 157	Area of Land : 2.625 decimal
eed Details :	Deed No: I-152310286/2021, Que 1523010293/2021, Page: 428302 of Completion: 10/09/2021,	ery No: 1523200164461 - 428326, Date of Regis	2/2021, Serial No: stration: 06/09/2021, Date
32 District: North 24-Parganas, PS; Rajarhat, Mouza: Kalikapur, Gram Panchayat: PATHARGHATA,	Property Type: Land Transaction: [0101] Sale, Sale Document	Plot No : LR-864 Khatian: 157	Area of Land : 2.625 decimal
⊖ed Details :	Deed No: I-152310289/2021, Que 1523010290/2021, Page: 428377 of Completion: 10/09/2021,	ery No: 1523200164464 - 428401, Date of Regis	1/2021, Serial No: stration: 06/09/2021, Date
 33 District: North 24-Parganas, PS; Rajarhat, Mouza: Kalikapur, Gram Panchayat: PATHARGHATA, 	Property Type: Land Transaction: [0101] Sale, Sale Document	Plot No : LR-864 Khatian: 157	Area of Land : 2.625 decimal
eed Details :	Deed No: I-152310288/2021, Que 1523010291/2021, Page: 428352 of Completion: 10/09/2021,	ery No: 1523200164466 - 428376, Date of Regis	9/2021, Serial No: stration: 06/09/2021, Date
 34 District: North 24-Parganas, PS; Rajarhat, Mouza: Kalikapur, Gram Panchayat: PATHARGHATA, 	Property Type: Land Transaction: [0101] Sale, Sale Document	Plot No : LR-864 Khatian: 3141	Area of Land : 1.65 decimal
eed Details :	Deed No: I-152313863/2021, Que 1523013905/2021, Page: 649980 of Completion: 30/11/2021,	ery No: 1523200206429 - 650009, Date of Regis	7/2021, Serial No: stration: 23/10/2021, Date
35 District: North 24-Parganas, PS; Rajarhat, Mouza: Kalikapur, Gram Panchayat: PATHARGHATA,	Property Type: Land Transaction: [0101] Sale, Sale Document	Plot No : LR-864 Khatian: 3142	Area of Land : 1.65 decimal
Geed Details :	Deed No: I-152313863/2021, Que 1523013905/2021, Page: 649980 of Completion: 30/11/2021,		
 36 District: North 24-Parganas, PS; Rajarhat, Mouza: Kalikapur, Gram Panchayat: PATHARGHATA, 	Property Type: Land Transaction: [0101] Sale, Sale Document	Plot No : LR-864 Khatian: 1342	Area of Land : 1.65 decimal (1 Katha)
Ceed Details :	Deed No: I-152313865/2021, Que 1523013904/2021, Page: 650057 of Completion: 30/11/2021,		
 37 District: North 24-Parganas, PS; Rajarhat, Mouza: Kalikapur, Gram Panchayat: PATHARGHATA, 	Property Type: Land Transaction: [1401] Power of Attorney related to immovable properties, General Power of Attorney related to immovable properties	Plot No : LR-864 Khatian: 103	Area of Land : 7 decimal
Jed Details :	Deed No: I-152315630/2021, Que 1523016522/2021, Page: 634052 of Completion: 25/11/2021,	ery No: 1523200232657 - 634072, Date of Regis	2/2021, Serial No: stration: 12/11/2021, Date
38 District: North 24-Parganas, PS; Rajarhat, Mouza: Kalikapur, Gram Panchayat: PATHARGHATA,	Property Type: Land Transaction: [0101] Sale, Sale Document	Plot No : LR-864 Khatian: 103	Area of Land : 7 decimal
ed Details :	Deed No: I-152303482/2022, Que 1523003255/2022, Page: 155138 of Completion: 28/02/2022,		
39 District: North 24-Parganas, PS; Rajarhat, Mouza: Kalikapur, Gram Panchayat: PATHARGHATA,	Property Type: Land Transaction: [1401] Power of Attorney related to immovable properties, General Power of Attorney related to immovable properties	Plot No : LR-864 Khatian: 426	Area of Land : 6.25 decimal
Seed Details :	Deed No: I-152304262/2021, Que 1523004295/2021, Page: 176838 of Completion: 25/03/2021,	ry No: 1523300060319 - 176858, Date of Regis	0/2021, Serial No: stration: 19/03/2021, Date
40 District: North 24-Parganas, PS; Rajarhat, Mouza: Kalikapur, Gram Panchayat: PATHARGHATA,	Property Type: Land Transaction: [0101] Sale, Sale Document	Plot No : LR-864 Khatian: 1270	Area of Land : 10.5 decimal



deed Details :	Deed No: I-152311553/2022, Que 1523011377/2022, Page: 467929 of Completion: 18/07/2022,	ery No: 1523200205154 - 467966, Date of Regi	0/2022, Serial No: stration: 15/07/2022, Date
41 District: North 24-Parganas, PS; Rajarhat, Mouza: Kalikapur, Gram Panchayat: PATHARGHATA,	Property Type: Land Transaction: [0101] Sale, Sale Document	Plot No : LR-864 Khatian: 1270	Area of Land : 10.5 decimal
eed Details :	Deed No: I-152312133/2022, Que 1523011579/2022, Page: 490835 of Completion: 27/07/2022,	ery No: 1523200215253 - 490865, Date of Regi	1/2022, Serial No: stration: 26/07/2022, Date
42 District: North 24-Parganas, PS; Rajarhat, Mouza: Kalikapur, Gram Panchayat: PATHARGHATA,	Property Type: Land Transaction: [0101] Sale, Sale Document	Plot No : LR-864 Khatian: 1270	Area of Land : 17.5 decimal
eed Details :	Deed No: I-152311703/2022, Que 1523011588/2022, Page: 474313 of Completion: 20/07/2022,		
43 District: North 24-Parganas, PS; Rajarhat, Mouza: Kalikapur, Gram Panchayat: PATHARGHATA,	Property Type: Land Transaction: [0138] Sale, Development Power of Attorney after Registered Development Agreement	Plot No : LR-864 Khatian: 1141	Area of Land : 5 decimal
eed Details :	Deed No: I-152313147/2022, Que 1523013022/2022, Page: 524125 of Completion: 17/08/2022,	ry No: 1523800235737 - 524153, Date of Regi	9/2022, Serial No: stration: 16/08/2022, Date
44 District: North 24-Parganas, PS; Rajarhat, Mouza: Kalikapur, Gram Panchayat: PATHARGHATA,	Property Type: Land Transaction: [0138] Sale, Development Power of Attorney after Registered Development Agreement	Plot No : LR-864 Khatian: 2955	Area of Land : 3 decimal
Deed Details :	Deed No: I-152313147/2022, Que 1523013022/2022, Page: 524125 of Completion: 17/08/2022,		
45 District: North 24-Parganas, PS; Rajarhat, Mouza: Kalikapur, Gram Panchayat: PATHARGHATA,	Property Type: Land Transaction: [0110] Sale, Development Agreement or Construction agreement	Plot No : LR-864 Khatian: 1355	Area of Land : 3.3 decimal (2 Katha)
eed Details :	Deed No: I-152316560/2023, Que 1523016536/2023, Page: 561752 of Completion: 17/11/2023,		
46 District: North 24-Parganas, PS; Rajarhat, Mouza: Kalikapur, Gram Panchayat: PATHARGHATA,	Property Type: Land Transaction: [0101] Sale, Sale Document	Plot No : LR-864 Khatian: 3141	Area of Land : 1.65 decimal
eed Details :	Deed No: I-152300283/2024, Que 1523017375/2023, Page: 24063 - Completion: 16/01/2024,		
47 District: North 24-Parganas, PS; Rajarhat, Mouza: Kalikapur, Gram Panchayat: PATHARGHATA,	Property Type: Land Transaction: [0101] Sale, Sale Document	Plot No : LR-864 Khatian: 3142	Area of Land : 1.65 decimal
ed Details :	Deed No: I-152300283/2024, Que 1523017375/2023, Page: 24063 - Completion: 16/01/2024,		
48 District: North 24-Parganas, PS; Rajarhat, Mouza: Kalikapur, Gram Panchayat: PATHARGHATA,	Property Type: Land Transaction: [0101] Sale, Sale Document	Plot No : LR-864 Khatian: 1342	Area of Land : 1.65 decimal (1 Katha)
eed Details :	Deed No: I-152300286/2024, Que 1523017376/2023, Page: 24228 - Completion: 16/01/2024,		
49 District: North 24-Parganas, PS; Rajarhat, Mouza: Kalikapur, Gram Panchayat: PATHARGHATA,	Property Type: Land Transaction: [0903] Declaration, Cancellation of Agreement / Declaration	Plot No : LR-864 Khatian: 1141	Area of Land : 5 decimal
deed Details :	Deed No: I-152309525/2023, Que 1523007557/2023, Page: 316152 of Completion: 03/07/2023,		
50 District: North 24-Parganas, PS; Rajarhat, Mouza: Kalikapur, Gram Panchayat: PATHARGHATA,	Property Type: Land Transaction: [0903] Declaration, Cancellation of Agreement / Declaration	Plot No : LR-864 Khatian: 2955	Area of Land : 3 decimal
Deed Details :	Deed No: I-152309525/2023, Que 1523007557/2023, Page: 316152 of Completion: 03/07/2023,		
	- 38 -		

51 District: North 24-Parganas, PS: Rajarhat, Mouza: Kalikapur, Gram 'Panchayat: PATHARGHATA,

Deed Details :


CCCCCCCCCCCCCCCCCCCCCCC

Y

Property Type: Land Transaction: [0138] Sale, Development Power of Attorney after Registered Development Agreement Plot No : LR-864 Khatian: 1355 Area of Land : 3.3 decimal (2 Katha)

Deed No: I-152316571/2023, Query No: 15238002742922/2023, Serial No: 1523016547/2023, Page: 562075 - 562091, Date of Registration: 03/11/2023, Date of Completion: 17/11/2023,

(Mr Sanjoy Basak) A.D.S.R. RAJARHAT OFFICE OF THE A.D.S.R. RAJARHAT



Date of Application: 24-06-2024

Serial No of Application 1501039841/2024 Search No 1501039842/2024 Search for the Years From 1994 To 1995 **Record** Available From 13/07/2009 onwards Property to be Searched District: North 24-Parganas, PS: Rajarhat, Mouza: Kalikapur, Plot No: RS- 00864 From whom Received Sk Abdul Hannan Fees Paid under Articles 21-

F1(i)

F1(ii) 1/-

Search Result:


No Record Found

(Mr Rajendra Prasad Upadhyay) D.S.R. - I NORTH 24-PARGANAS OFFICE OF THE D.S.R. - I NORTH 24-PARGANAS



Please allow the appleant to search the decrease for the year 1994

For A.D.S.R. (Records) North 24-Parganas



Date of Application: 24-06-2024

Serial No of Application 1501039842/2024 Search No 1501039843/2024 Search for the Years From 1994 To 1995 **Record Available** From 13/07/2009 onwards Property to be Searched District: North 24-Parganas, PS: Rajarhat, Mouza: Kalikapur, Plot No: LR- 00864 From whom Received Sk Abdul Hannan Fees Paid under Articles F1(i) F1(ii) 1/-

21-

Search Result:


No Record Found

(Mr Rajendra Prasa Upadhyay) D.S.R. - I NORTH 24-PARGANAS OFFICE OF THE D.S.R. - I NORTH 24-PARGANAS



Notor. B DR/DSR/ADSR Please allow the applicant to search. the decreases for the year 199.4 . 1995 ...

For A.D.S.R. (Records) North 24-Pargana



Date of Application: 24-06-2024


Serial No of Application	1501039844/2024	Search No	1501039845/2024
Search for the Years	From 1994 To 2024	Record Available	From 13/07/2009 onwards
Property to be Searched	District: North 24-Pa	arganas, PS: Rajarhat, Mouza: Kalik	The presence of the second of the second sec
From whom Received	Sk Abdul Hannan		
Fees Paid under Articles	F1(i) 2 /-	F1(ii) 28 /-	

Search Result:

No Record Found

(Mr Rajendra Prasad Upadhyay) D.S.R. - I NORTH 24-PARGANAS OFFICE OF THE D.S.R. - I NORTH 24-PARGANAS





Date of Application: 24-06-2024

Serial No of Application	1501039846/2024	Search No	1501039847/2024
Search for the Years	From 1994 To 2024	Record Available	From 13/07/2009 onwards
Property to be Searched	District: North 24-Parganas	s, PS: Rajarhat, Mouza: Kalil	
From whom Received	Sk Abdul Hannan		

F1(ii) 28 /-

Fees Paid under Articles F1(i) 2 /-


Search Result:

No Record Found

lol

(Mr Rajendra Prasad Vpadhyay) D.S.R. - I NORTH 24-PARGANAS OFFICE OF THE D.S.R. - I NORTH 24-PARGANAS





<u>াশ্চিমবঙ্গের খতিয়ান ও দাগের তথ্য</u>

BanglarBhumi - বাংলার জমির তথ্য Android App on বিজ্ঞান্য

ভূমি সংস্কার এবং উদ্বাস্ত ত্রান ও পুনর্বাসন দণ্ডরের তথ্য Land Reforms and Refugee Relief and Rehabilitation Department info.

জেলাঃ [15]উত্তর ২৪ পরগণা
রকঃ [07]রাজারহাট
মৌজাঃ [040]কালিকাপুর

Annexure- 'CI'

(Live Data As On 26/06/2024,12:55:14) জে.এল নং 40 থানা রাজারহাট


8

Land and

দাগ নং	শ্রেণী	জমির মোট পরিমাণ(একর)	দাগের ম্যাপ
864	বাগান	1.05	

খতিয়ান নং	রায়তের নাম	পিতা/স্বামী	অংশ	অংশ পরিমাণ(একর)	মন্তব্য
127	কান্ত মন্ডল	বলাই মণ্ডল	0.0021	0.0100	Nil
1105	বিকাশ সরদার	অজিত	0.0032	0.0000	Nil
1141	অন্নপূর্ণা সরদার	কান্তরাম সরদার	0.0672	0.0600	Nil
1270	শাশ্বত ডেভেলপার	প্রাঃ লিঃ	0.6514	0.7200	Nil
1342	রমেণ বন্দ্যোপাদ্ধায়	সুকুমার	0.0157	0.0200	Nil
1355	সুব্রত মুখার্জী .	সুধীর	0.0314	0.0300	Nil
1961	প্রতীম সাহা	পরিমল সাহা	0.0053	0.0000	Nil
2914	শ্রীমতী বিনু মাজী	তাপস কুমার মাজী	0.0451	0.0500	Nil
2955	তাপস সরদার	কান্তরাম সরদার	0.0443	0.0500	Nil
3013	শীলা ঘোষ	দেবাশীষ ঘোষ	0.0471	0.0500	Nil
3141	জ্যোতিময় সাহা	বল্লভ চন্দ্র সাহা (মৃত)	0.0157	0.0200	Nil
3142	মালা সাহা	জ্যোতিময় সাহা	0.0158	0.0100	Nil
3746	সাস্বত ডেভলপার প্রা লি	ডায়রেস্টর	0.0557	0.0500	Nil

Declaimer: This Record is only for information purpose. Do not treat it as official documents. It is not an official app. The source of these data is the official portal of Land and Land Reforms and Refugee Relief and Rehabilitation Department (https://banglarbhumi.gov.in), which are available in public domain





Asset Based Search Report

CERSAI Details

PAN	AAECC5770G
CERSAI GSTIN	07AAECC5770G1ZN
HSN Code/SAC	998439
Quantity Units/Unique Quantity Code	N.A.

User Details

Report Download Date	16-09-2024 13:09:34.389
Transaction ID / QRF NO	200320731675
Generated by	Public User

Transaction Details

Type of Transaction	Asset Based Search
Created By	Public User
Creation Date	16-09-2024
Approval/Modification Date	16-09-2024
Search Reference Number	6915962164370

Search Criteria Entered

Asset Category	Immovable
Type Of Asset	Residential
Description Of Asset	
Survey Number / Municipal Number	
Plot Number	DAG NO 864
House / Flat Number / Unit No	
Floor No	
Building / Tower Name / Number	
Name of the Project / Scheme / Society / Zone	
Street Name / Number	
Pocket	
Locality / Sector	
City / Town / Village	KALIKAPUR
District	NORTH 24 PARC
State / UT	West Bengal
Pin Code / Post Code	700135

GANAS



Search Output Details

No Match Found

RMS Details

Transaction Fees	₹10.00
Total Transaction Amount	₹10.00
GST Amount	₹1.80

--- End Of Report ---

ANNEXURE - E

Ministry Of Corporate Affairs

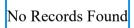
Date : 18-09-2024 4:58:58 pm

Company Information

CIN	U70101WB2007PTC112421
Company Name	SASWAT DEVELOPER PRIVATE LIMITED
ROC Name	ROC Kolkata
Registration Number	112421
Date of Incorporation	04/01/2007
Email Id	cal@arclimited.com
Registered Address	OM TOWERS, ROOM NO - 901 9TH FLOOR, 32, J. L. NEHRU ROAD, KOLKATA, West Bengal, India, 700071
Address at which the books of account are to be maintained	-
Listed in Stock Exchange(s) (Y/N)	No
Category of Company	Company limited by shares
Subcategory of the Company	Non-government company
Class of Company	Private
ACTIVE compliance	ACTIVE Compliant

Authorised Capital (Rs)	1,00,00,000			
Paid up Capital (Rs)	44,60,000			
Date of last AGM	30/09/2023			
Date of Balance Sheet	31/03/2023			
Company Status	Active			
Jurisdiction				
ROC (name and office)	ROC Kolkata			
RD (name and Region)	RD, Eastern Region			

Index of Charges



Director/Signatory Details

Sr. No	DIN/PAN	Name	Designation	Date of Appointment	Cessation Date	Signatory
1	00382142	BANWARILAL SHARMA	Director	04/01/2007	-	Yes
2	00382187	SHANKAR SHARMA	Director	15/02/2007	-	Yes
3	00382216	TRILOCHAN SHARMA	Director	04/01/2007	-	Yes
4	02530162	GIRISH SHARMA	Director	14/02/2023	-	Yes